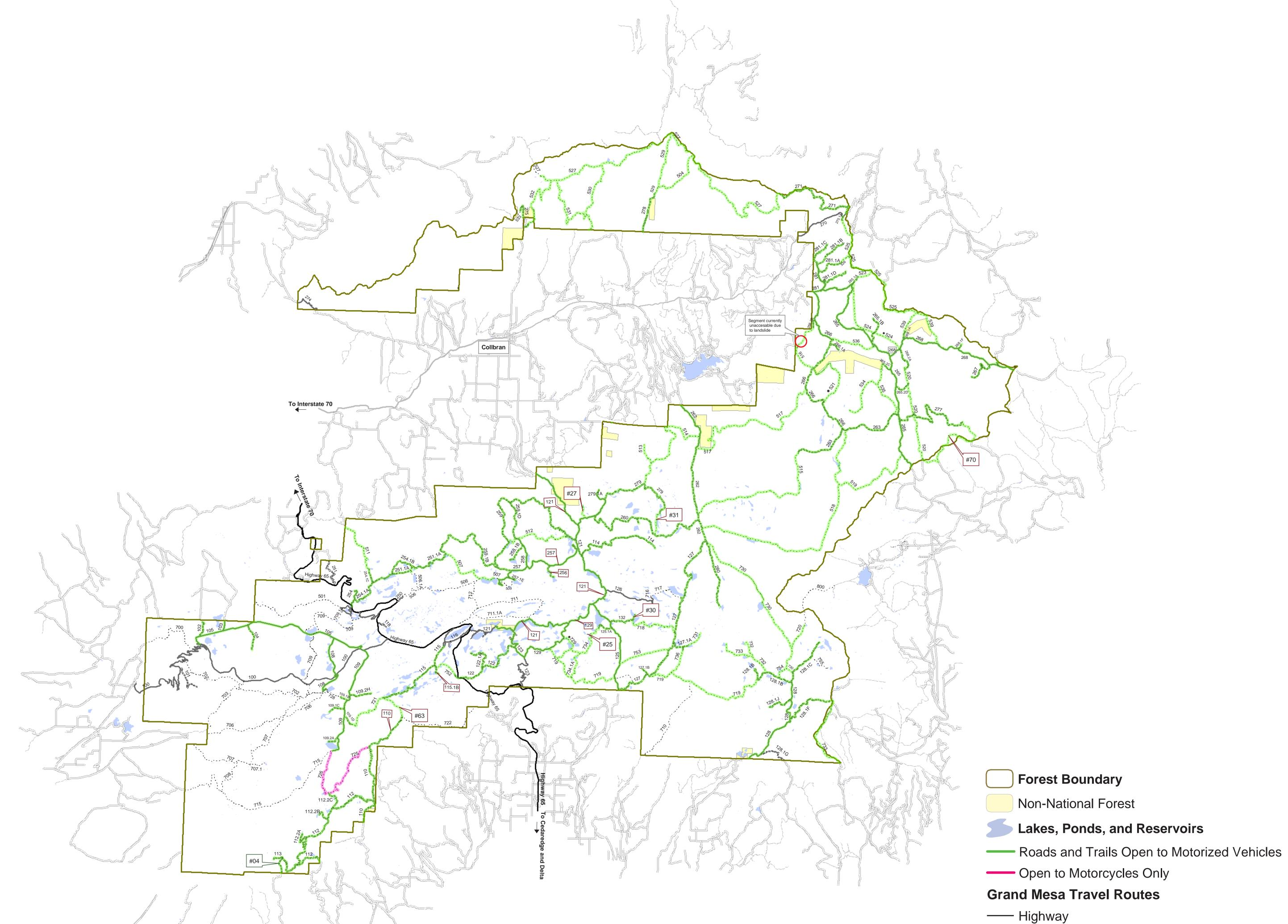

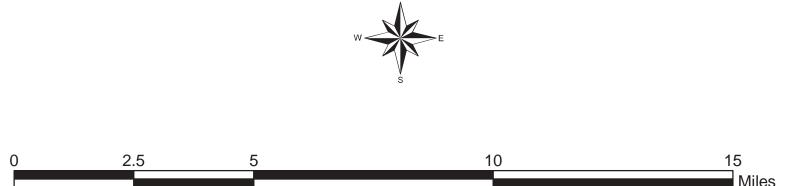
Grand Mesa National Forest Travel Plan Decision As Amended December 2003







(Prodection)

Grand Me	sa Travel Manageme	ent Decision
The followi	ng routes will be opened	for OHV use:
Route #	Name	Length
04	Alkali Creek*	1.00
25	Trout Lake	0.26
27	Carpenter	0.68
30	Bonita*	0.64
31	Youngs Ditch	1.25
63	Granby	1.60
70	Lower Burn	3.60
110	Dirty George**	1.14
115.1B	Granby Res. Rd.**	0.46
121	Trickle Park Rd.**	12.30
129	Haypark Rd.**	2.24
256	Forty Acre Rd**	0.80
257	Cottonwood Rd**	3.50
268	Owens Creek Rd.**	0.25
*Routes to be	newly opened to Full Size	ed and ATV use
	existing improved roads cu	
	l sized vehicle traffic which	• 1
be	eing opened to use by AT	V's.

Improved Road
Unimproved Road
Trail
Off Forest Routes
State Highway
Improved; Paved
Improved; Unknown Surface
Trail
* Previous Decision Exists to Open Route, Pending Reconstruction.

⁰⁰⁰ > Routes Opened to ATV's in 2003 Decision

Off Forest Routes are shown for information only, and do not reflect USFS decisions. Not all Routes are open to the Public.

Created by: Cheryl O'Brien September 9, 2003